

🗗 What is Wiselmage for AutoCAD? $^{\odot}$

WiseImage for AutoCAD solves the problem of incorporating scanned raster data into a CAD environment. It is an AutoCAD application for raster editing, raster-to-vector conversion and drawing revision. WiseImage enables you to make quick changes, do editing and correction or automatic and semi-automatic raster-to-vector conversion of scanned technical drawings, maps, plans, drafts, sketches and other graphics. It blends raster and vector with CAD functionality and image processing capabilities perfectly, everything in one single application.

AutoCAD 2020 compatible
CAD-style raster processing
Ultimate image enhancement tools
Automatic and semi-automatic
R2V conversion

ABBYY FineReader 10 in Pro version

Built-in Scanning module

Advanced PDF engine

Wiselmage features

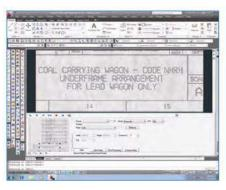
All WiseImage commands are perfectly integrated into the AutoCAD environment. AutoCAD's CAD functionality combined with WiseImage's high-end image processing, results in a strong synergetic AutoCAD that is capable of processing scanned drawings, satellite imagery, or other raster files as the best image processing application. Raster-to-vector conversion and map digitizing has never been easier.

What are Wiselmage's benifits?

WiseImage provides the most advanced solution for raster, vector and raster-to-vector conversion. With the powerful suite of tools in WiseImage you can edit scanned drawings and maps easily. WiseImage allows you to save drafting time and boost your productivity. The time from customer request until completion can be dramatically shortened all without having to reduce the quality or price of your work.

One step from scanner to CAD

Large format scanners produce high-quality black and white, greyscale, or colour raster images. To effectively transfer scanned drawings to CAD efficient post-processing software is necessary; the ideal solution is WiseImage for AutoCAD with the built-in scanning module called WiseScan. It provides native support for most wide-format scanners with Image clean-up, correction, calibration, bit-depth reduction and raster-to-vector conversion.



WiseScan

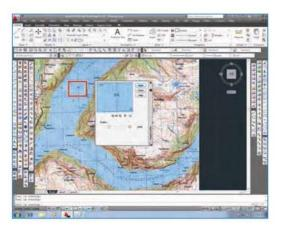
High quality image processing with precision

Exact calibration is essential when processing scanned drawings. WiseImage multiple options for selecting the most suitable method, importing coordinate values or assigning point positions manually. High quality transformation algorithms provide very accurate results. Full colour images are huge so it is vital to minimize image sizes. WiseImage can do this without any loss of information. Coloured areas can be combined with the help of this technology the number of colours in an image can be reduced from millions to tens. In WiseImage it is possible to crop, change resolution, scale, deskew, and calibrate colour and greyscale raster images. It is possible to change brightness, contrast, hue and saturation and adjust the colour gamut, improve image quality and apply colour. Users can rasterize vectors to generate ISO compliant raster as often required for compliancy purposes. Merging monochrome and colour images is also a one-click task.

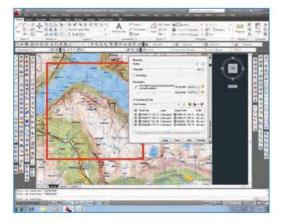
Intelligent raster objects and tracing

WiseImage has several advanced options for working with raster and vector data. One such option is the unique technology to select raster objects and separate them into layers.

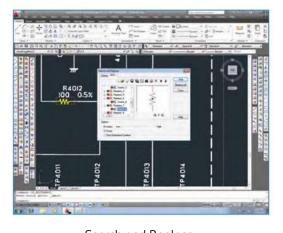




Adaptive Blur



Colour raster-to-vector conversion



Search and Replace

This feature is based on the intelligent selections and the smart WiseObject (text, hatches, and lines) selection. WiseImage has an advanced tracing function (semi-automatic-interactive raster to vector conversion) also for colour, grey scale or monochrome images. In addition to easy detailed objects tracing in WiseImage, it is possible to trace raster shapes that correspond with vector templates. Select a raster shape and WiseImage will automatically match it to the appropriate vector object from a default Symbol Library or a customized library created to match user requirements. The polyline tracing feature includes auto-detection of tracing direction.

Automatic raster-to-vector conversion (Pro version)

When applying automatic vectorization, the user needs to set recognition parameters before starting the procedure. Wiselmage for AutoCAD recognizes and converts to corresponding vector objects raster lines, arcs, circles, symbols, points, polylines, outlines, hatches and text. The program also recognizes raster line types, widths and dimension arrows. The results of automatic vectorization often requires further correction- this can be done automatically with tools that will merge vector fragments, create orthogonal lines, and round objects widths to specified values. Resulting vector objects can be separated by weight, AutoCAD layers and colour. During automatic raster-to-vector conversion Wiselmage for AutoCAD converts raster text to AutoCAD text entities. It is also possible to convert raster text to polylines or outlines. Text recognition is provided by the world leading FineReader OCR Engine 10.0. You can also use external OCR modules.

Working with Symbols

Wiselmage has several advanced options for working with raster and vector data. One of them is the unique technology to select or separate raster objects into other layers, which is based on intelligent selections and a brand new selection engine including the smart WiseObject (text, hatches, lines) selection. This feature is complimentary to the well-known Symbol Search-and Replace feature of WiseImage.

